

Awel y Môr Offshore Wind Farm

Category 6: Environmental Statement

Volume 6, Annex 10.5: SLVIA Visualisations - Figure 35 (ViewPoint 8 - Beaumaris - Wales Coast Path)

Date: April 2022 Revision: A Application Reference: 6.6.10.5.8 Pursuant to: APFP Regulation 5(2)(a)



Copyright ©2022 RWE Renewables UK

| REVISION | DATE | STATUS/ REASON FOR ISSUE | AUTHOR: | CHECKED BY: | APPROVED BY: |
|----------|---------------|--------------------------------|---------|----------------|-----------------|
| А | April 2022 | ES | OPEN | SLR/GoBe | RWE |
| | | | | | |
| | | | | | |
| | | | | | |
| | | | | | |

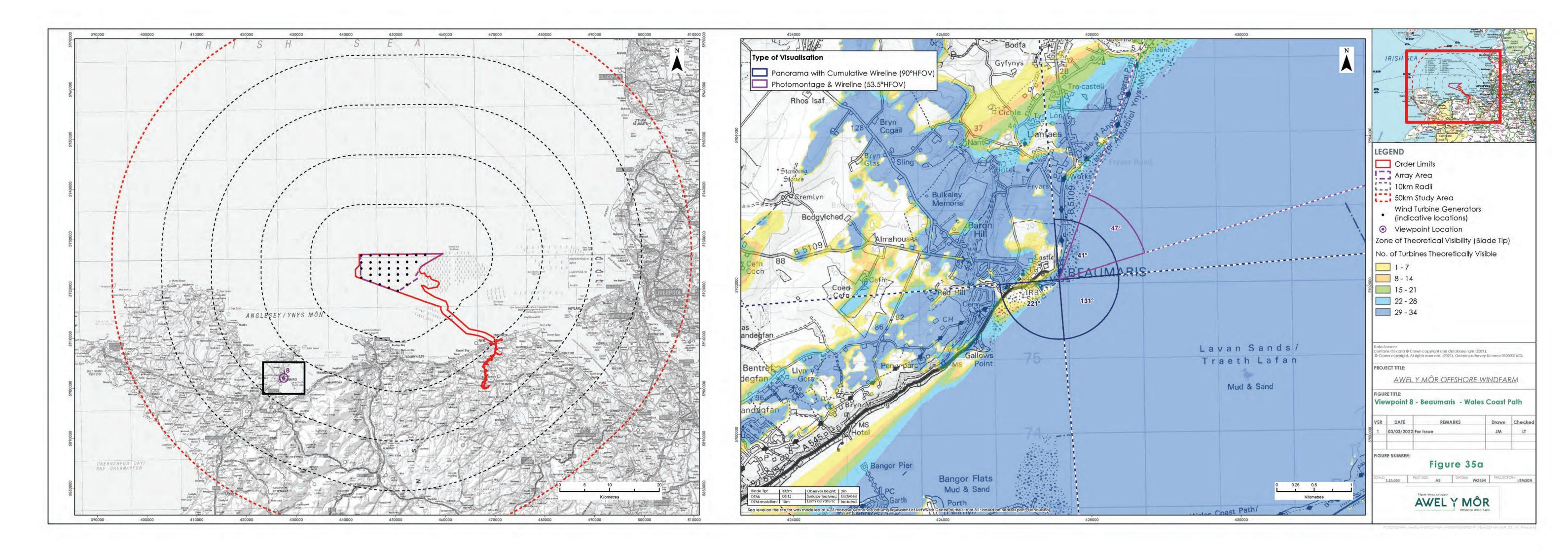
www.awelymor.cymru

RWE Renewables UK Swindon Limited

Windmill Hill Business Park Whitehill Way Swindon Wiltshire SN5 6PB T +44 (0)8456 720 090 www.rwe.com

Registered office: RWE Renewables UK Swindon Limited Windmill Hill Business Park Whitehill Way Swindon





| | | | F | | |
|---------------------|-------------------|-----|---|---|------|
| * | | 34 | | | |
| | | No. | | | |
| | | | | | |
| | | | | | H we |
| | | | | | |
| | S. P. STATIST | 1 | | | |
| | | | | T | |
| Baseline photograph | | | | | |
| | | | | | |
| | | | | | |
| | | | | | |
| | | | | | |
| | | | | | |
| | | | | | |
| | | | | | |
| | | | | | |
| | | | | | |
| | | | | | |
| | | | | | |

Wireline drawing

OS reference: 260877 E 376060 N Eye level: 1.9 mAOD Direction of view: 41° Nearest turbine: 25.508 km

Horizontal field of view: 90° (cylindrical projection) Principal distance: Paper size: Correct printed image size: 820 x 130 mm

522 mm 841 x 297 mm (half A1)

Canon EOS 6D Canon EF 50mm f/1.4 Camera: Lens: Camera height: 1.5 m Date and time: 24.04.2021 15:23







Figure: 35b Viewpoint 8: Beaumaris - Wales Coast Path

Awel y Môr Offshore Wind Farm © Crown copyright, All rights reserved (2021). Licence number 0100031673

| | 2 | |
|--|----------|--|
| | | |
| | | |
| | | |
| | | |
| | | |
| | <image/> | |







Figure: 35c Viewpoint 8: Beaumaris - Wales Coast Path

© Crown copyright, All rights reserved (2021). Licence number 0100031673



Eye level: 1.9 mAOD Direction of view: 221° Nearest turbine: 25.508 km Principal distance: Paper size: Correct printed image size: 820 x 130 mm

522 mm 841 x 297 mm (half A1)

Canon EOS 6D Canon EF 50mm f/1.4 Lens: Camera height: 1.5 m Date and time: 24.04.2021 15:23

Viewpoint 8: Beaumaris - Wales Coast Path

Awel y Môr Offshore Wind Farm © Crown copyright, All rights reserved (2021). Licence number 0100031673

| Wireline drawing | | | | | |
|--|---|--|---|--|--|
| OS reference: 260877 E 376060 N | Horizontal field of view: | 53.5° (planar projection) | Camera: | Canon EOS 6D | |
| Eye level:1.9 mAODDirection of view:47°Nearest turbine:25.508 km | Principal distance: Paper size: Correct printed image size: | 812.5 mm 841 x 297 mm (half A1) 820 x 260 mm | Lens: Camera height: Date and time: | Canon EF 50mm f/1.4 1.5 m 24.04.2021 15:23 | |
| | | | | | |




Figure: 35e Viewpoint 8: Beaumaris - Wales Coast Path

Awel y Môr Offshore Wind Farm © Crown copyright, All rights reserved (2021). Licence number 0100031673



OS reference: 260877 E 376060 N Eye level: 1.9 mAOD Direction of view:47°Nearest turbine:25.508 km

Horizontal field of view:53.5° (planar projection)Principal distance:812.5 mm Paper size: Correct printed image size: 820 x 260 mm

812.5 mm 841 x 297 mm (half A1)

Camera:Canon EOS 6DLens:Canon EF 50mm f/1.4Camera height:1.5 mDate and time:24.04.2021 15:23

Figure: 35f Viewpoint 8: Beaumaris - Wales Coast Path Awel y Môr Offshore Wind Farm © Crown copyright, All rights reserved (2021). Licence number 0100031673

| | | | | 1 | (i) | |
|--------------------|-------------------|---------------------------------------|---------------------------|----------------|---------------------|--|
| | | | | | | |
| | | | | | | |
| | | = | | ==_ = | | |
| | | | | | | |
| | | | | | | |
| | | | | | | |
| | | | | | | |
| | | | | | | |
| | | | | | | |
| | | | | | | |
| | | | | | | |
| | | | | | | |
| | | | | | | |
| | | | | | | |
| | | | | | | |
| | | | | | | |
| | | | | | | |
| | | | | | | |
| | | | | | | |
| | | | | | | |
| | | | | | | |
| | | | | | | |
| | | | | | | |
| | | | | | | |
| | | | | | | |
| | | | | | | |
| | | | | | | |
| Mineline duewin | | | | | | |
| Wireline drawin | 19 | | | | | |
| OS reference: | 260877 E 376060 N | Horizontal field of view: | 53.5° (planar projection) | Camera: | Canon EOS 6D | |
| Eye level: | 1.9 mAOD | Principal distance: | 812.5 mm | Lens: | Canon EF 50mm f/1.4 | |
| Direction of view: | | Paper size: | 841 x 297 mm (half A1) | Camera height: | | |
| Nearest turbine: | 25.484 km | Correct printed image size: | 820 x 260 mm | Date and time: | 24.04.2021 15:23 | |
| | | · · · · · · · · · · · · · · · · · · · | | | | |
| | | | | | | |




Figure: 35g Viewpoint 8: Beaumaris - Wales Coast Path

© Crown copyright, All rights reserved (2021). Licence number 0100031673



 OS reference:
 260877 E 376060 N

 Eye level:
 1.9 mAOD

 Direction of view:
 47°

 Nearest turbine:
 25.484 km

Horizontal field of view:53.5° (planar projection)Principal distance:812.5 mm Paper size: Correct printed image size: 820 x 260 mm

812.5 mm 841 x 297 mm (half A1)

Camera:Canon EOS 6DLens:Canon EF 50mm f/1.4Camera height:1.5 mDate and time:24.04.2021 15:23

Figure: 35h Viewpoint 8: Beaumaris - Wales Coast Path Awel y Môr Offshore Wind Farm © Crown copyright, All rights reserved (2021). Licence number 0100031673



RWE Renewables UK Swindon Limited

Windmill Hill Business Park Whitehill Way Swindon Wiltshire SN5 6PB T +44 (0)8456 720 090 www.rwe.com

Registered office: RWE Renewables UK Swindon Limited Windmill Hill Business Park Whitehill Way Swindon